Proposed Diverging Diamond Interchange

Mike Gramza, PE, ODOT D2

District Planning and Engineering Administrator

Rick McGuckin, PE, DGL Consulting Engineers, LLC

Director of Transportation





Agenda

- Diverging Diamond Interchange (DDI)
- DDI Benefits
- Public Participation
- Existing Conditions
- Key Design Concepts
- Schedule





SR 25 over I-475 Perrysburg, Ohio

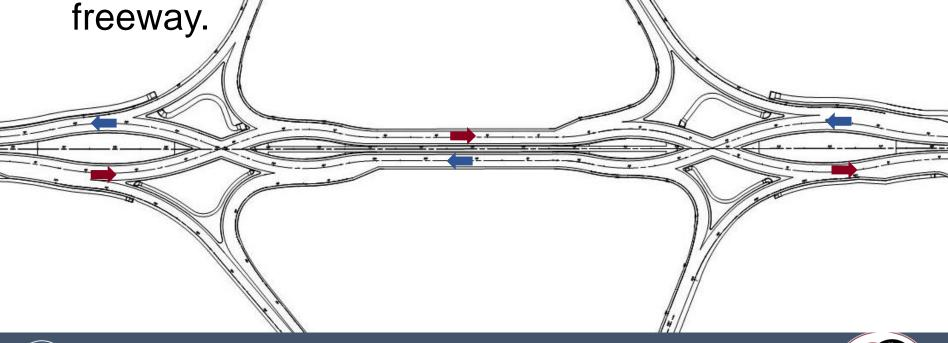






DDI definition

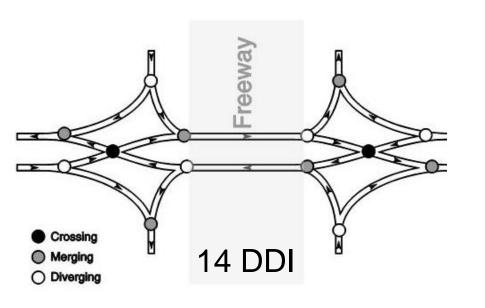
Diverging Diamond Interchange: a type of diamond interchange in which two directions of traffic on the non-freeway road cross to the opposite side on both sides of the bridge at the

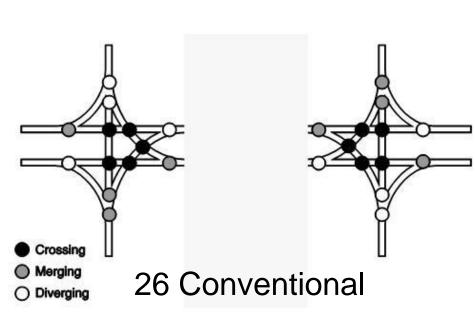






Safety ~ Fewer conflict points









Safety

- Better sight distance at turns
- Wrong way entry to ramps extremely difficult
- Shorter pedestrian crossings







Operational

- Two-phase signals reduce lost time at interchange
- Increased capacity
- Better storage between ramp terminals
- Left and right turns onto freeway may be freeflowing
- Reduce queue spillback potential





Cost Savings

- Minimal structure work
- Decreased construction time







SR 25 DDI History

- District Safety Review Team
- Funding
- City of Perrysburg Involvement






Existing Conditions







Structure (77.5' f/f parapet)








Traffic

- Traffic backups onto mainline IR-475
- Traffic queues observed to back out of turn lanes
- Crashes ~ 60 per year (expected 42)







Interchange Options

- ODOT District 2 looking into interchange modification options late 2012
- Early planning level research they contacted Gilbert Chlewicki, PE (DDI)

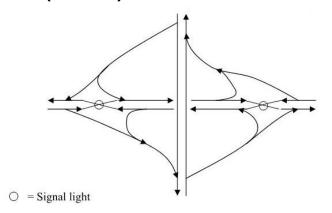



Figure 3. Diverging Diamond Interchange.

2nd Urban Street Symposium (Anaheim, California) — July 28-30, 2003





SR 25 over I-475 Perrysburg, Ohio







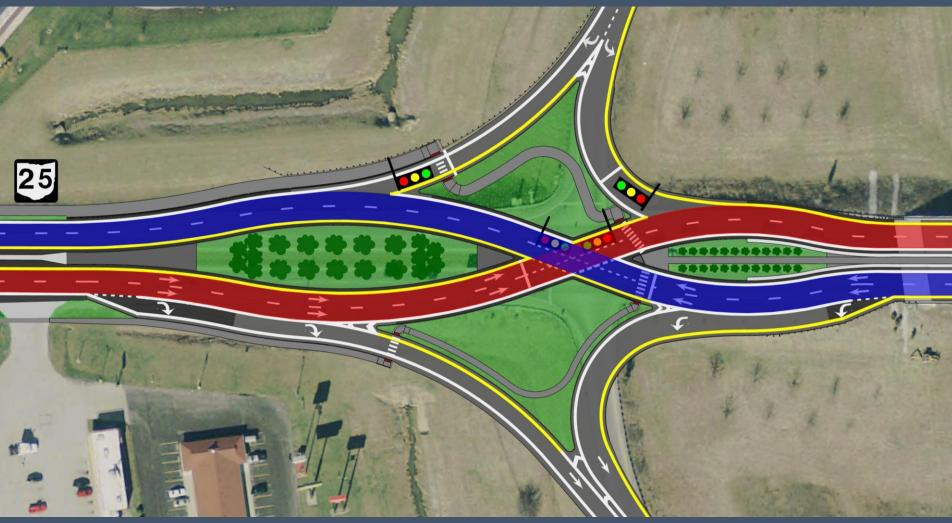
DDI & Key Design Concepts







Through Movements at Crossover







Left Turns at Exit Ramp







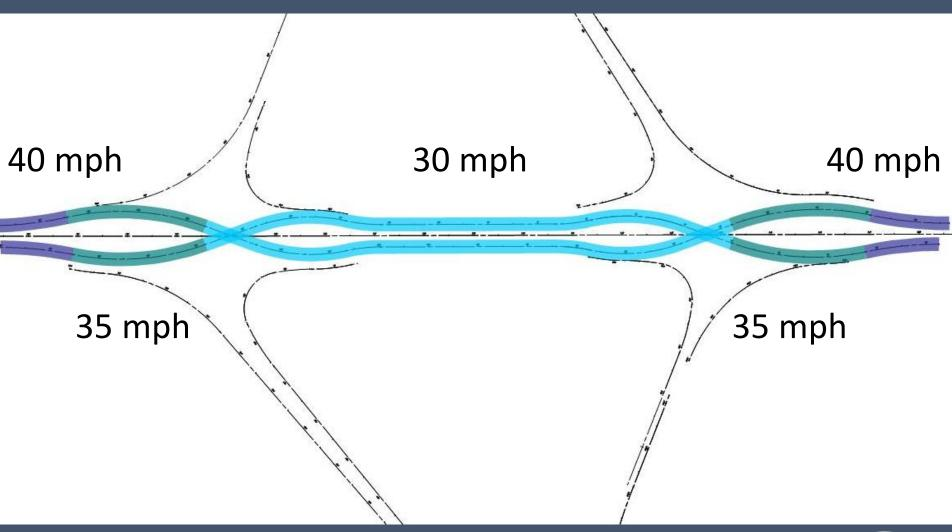
Right Turns at Exit Ramp







Design Speed (25 ~ 35 mph)

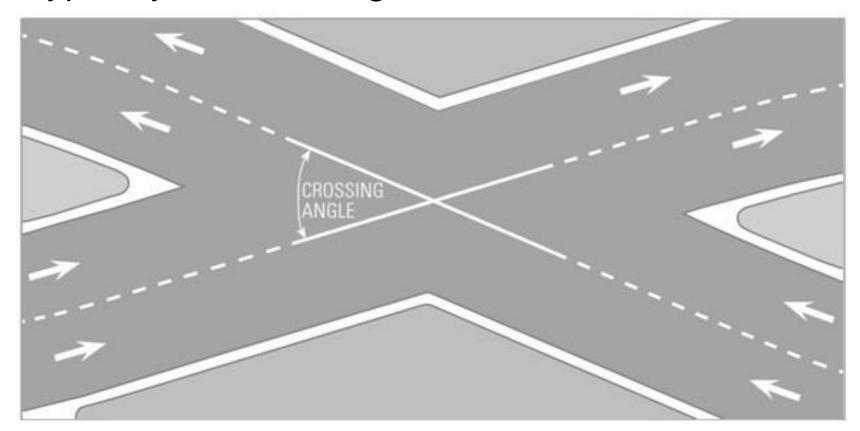






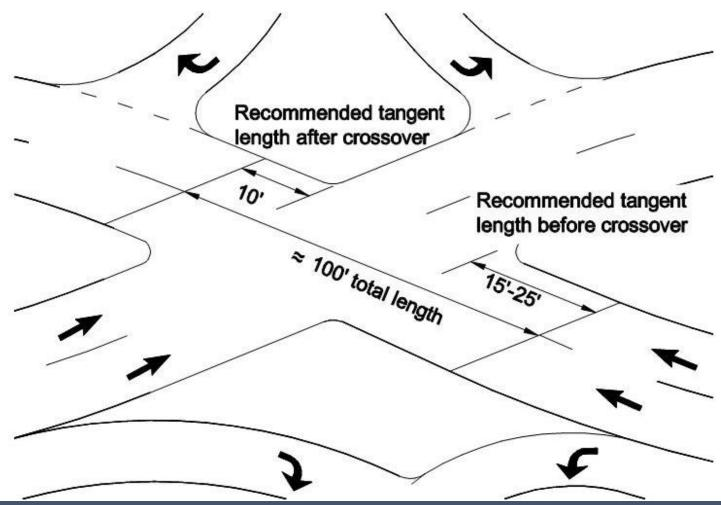
Crossover angle

Typically 30 to 60 degrees





Crossover Tangent

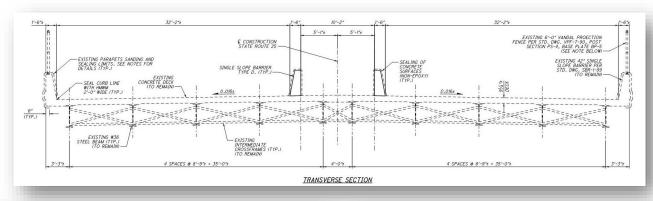


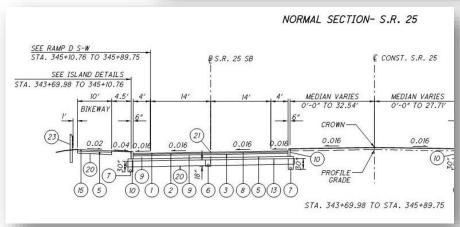




Additional Features

Pedestrian and Bike Facilities












Additional Features

Pedestrian and Bike Facilities





Additional Features

Landscaping

Native flowering plants

Spring flowers, green summer, fall color, winter

berries







Schedule

Fall 2016

Embankment / retaining wall / temp. pavement (no daytime lane closures)









Schedule

Spring 2017

- SR25 one lane each direction
- Bridge closure for one weekend
- 4 to 5 week off ramp closures

September 17, 2017 DDI Full Operation

October 15, 2017 Final Completion



